
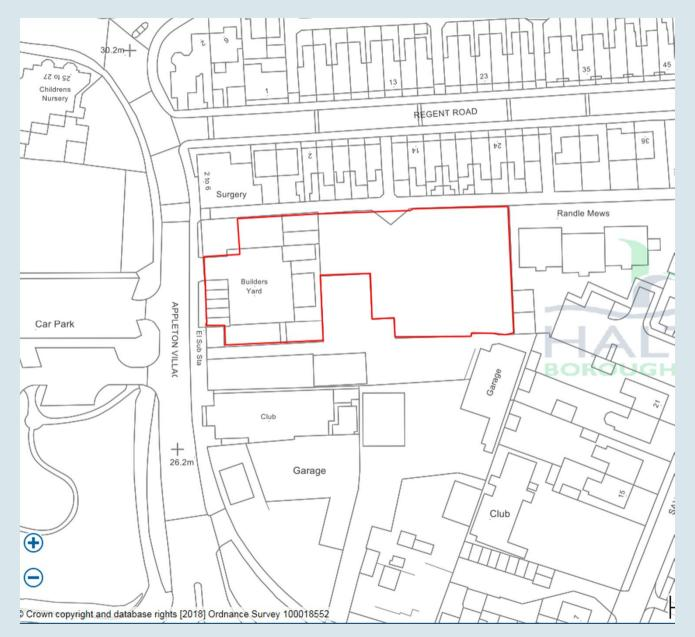
Development Control Committee 2nd July 2018





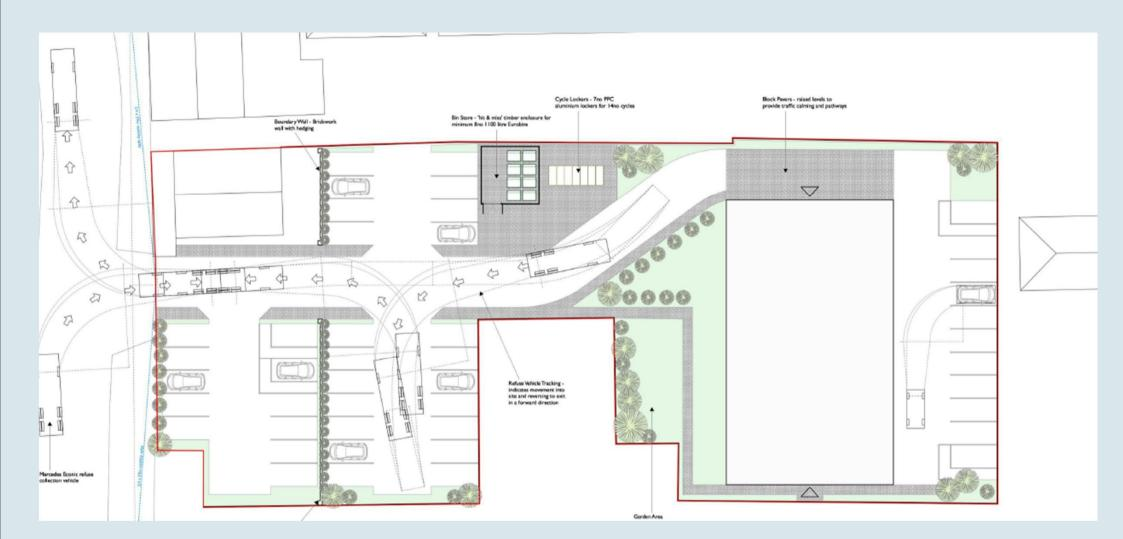




Application Number: 17/00389/FUL

Plan 1A: Location Plan

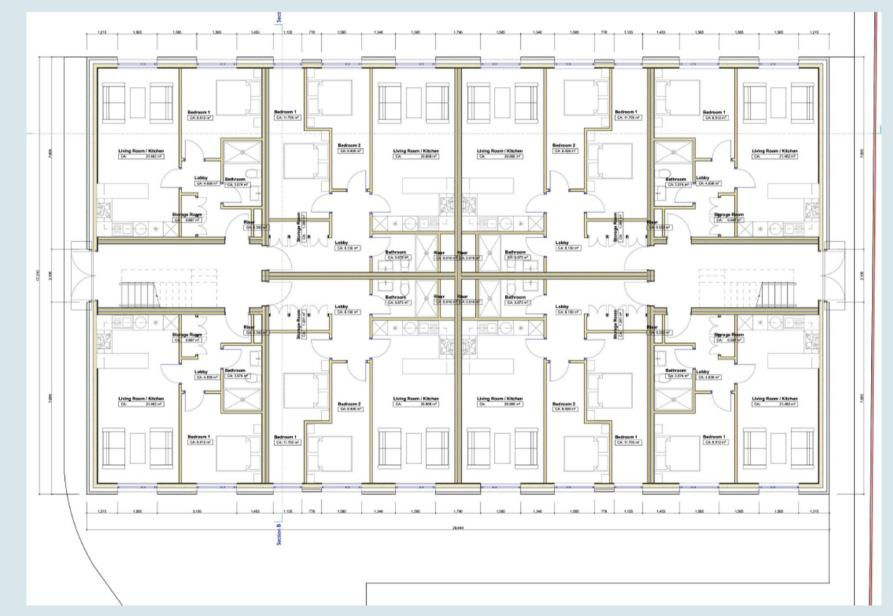




Application Number: 17/00389/FUL

Plan 1B: Site Plan





Application Number: 17/00389/FUL

Plan 1C: Ground Floor Layout Plan





Application Number: 17/00389/FUL

Plan 1D: Proposed Elevations

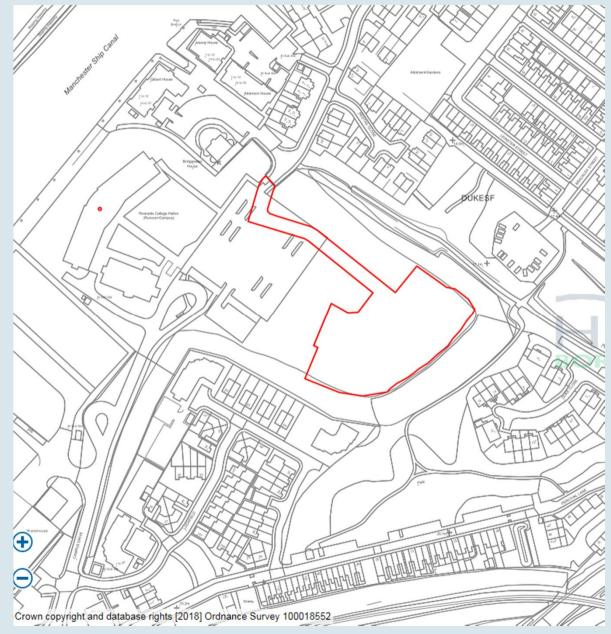




Application Number: 17/00389/FUL

Plan 1E : Aerial Photograph





Application Number: 18/00174/FUL

Plan 2A : Location Plan

HALTON BOROUGH COUNCIL

Development Control Committee



Application Number: 18/00174/FUL

Plan 2B : Layout Plan





Application Number: 18/00174/FUL

Plan 2C : Boundary Plan





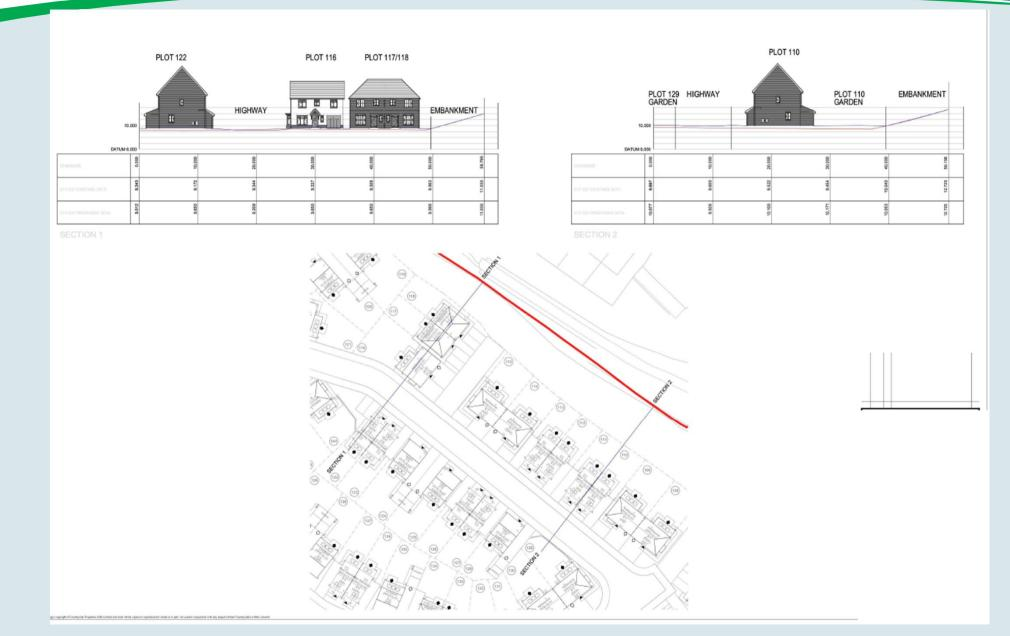


Application Number: 18/00174/FUL

Plan 2D : Street Scene Plan







Application Number: 18/00174/FUL

Plan 2E : Cross Section Plan





Application Number: 18/00174/FUL

Plan 2F : Landscape Strategy Plan

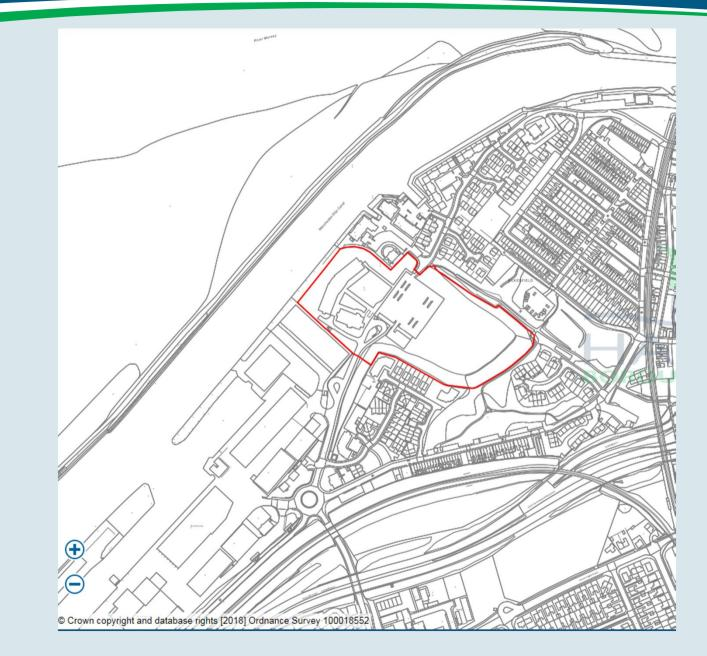




Application Number: 18/00174/FUL

Plan 2G : Aerial Photograph

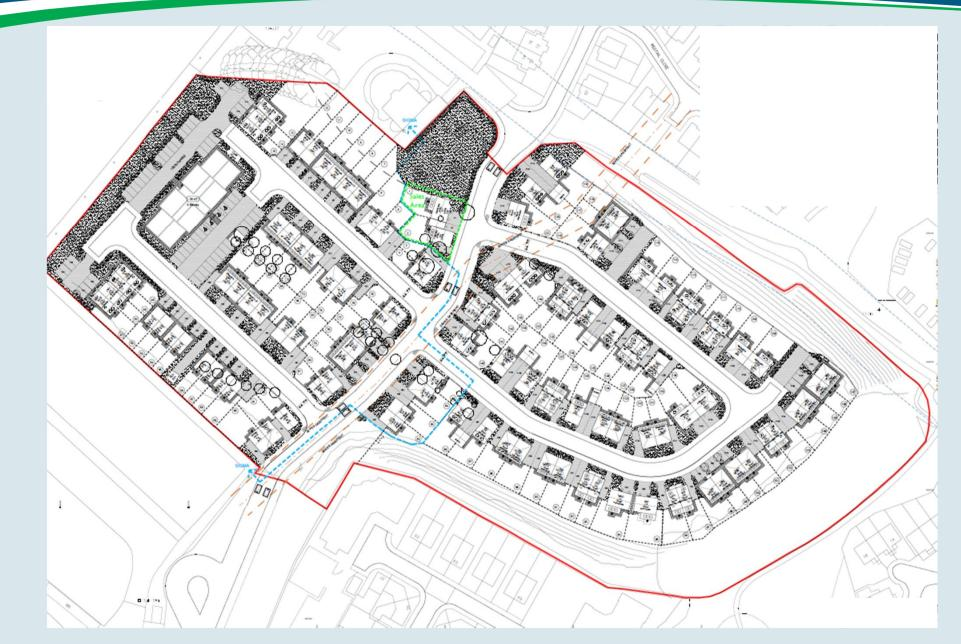




Application Number: 18/00176/REM

Plan 3A : Location Plan





Application Number: 18/00176/REM

Plan 3B : Layout Plan







Application Number: 18/00176/REM

Plan 3C : Boundary Plan



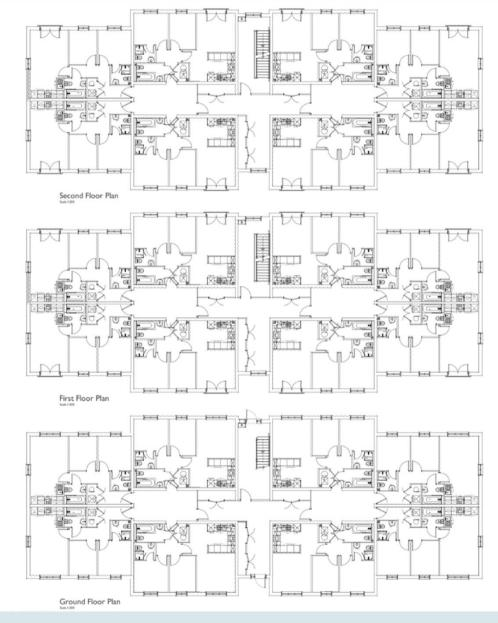




Application Number: 18/00176/REM

Plan 3D : Street Scene Plan

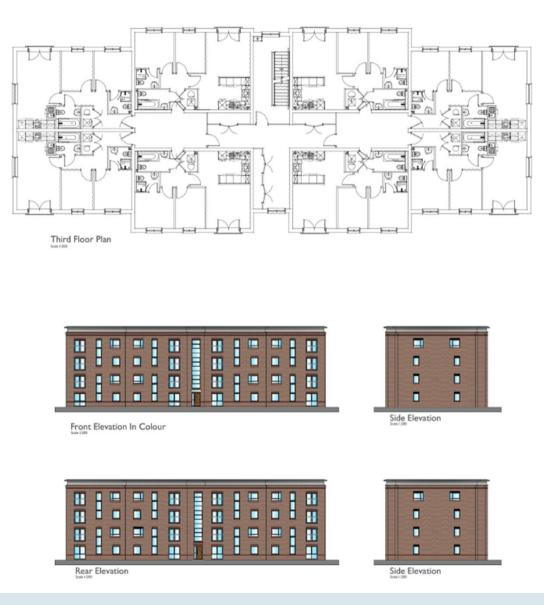




Application Number: 18/00176/REM

Plan 3E : Floor Plan (1)

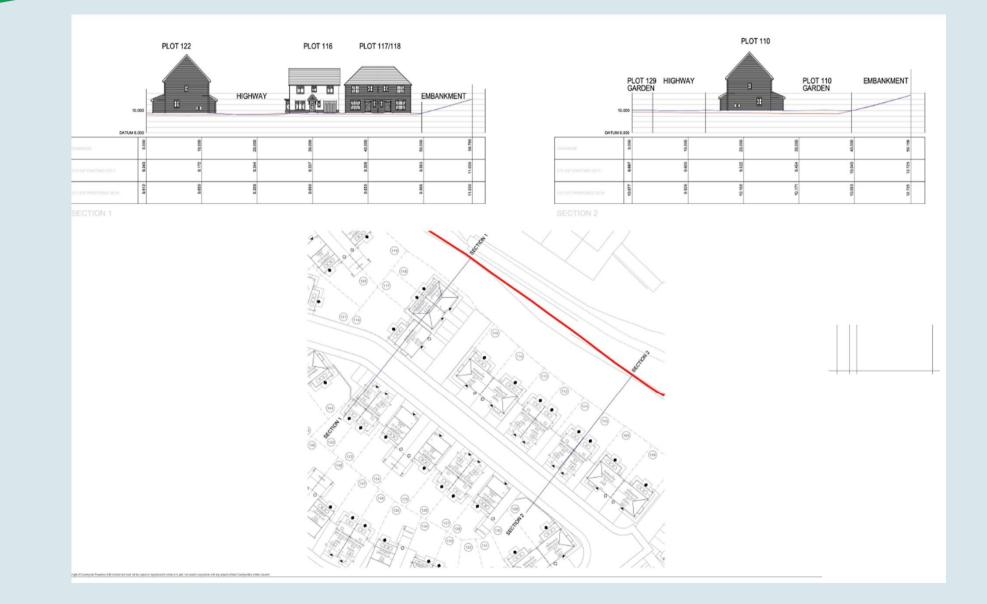




Application Number: 18/00176/REM

Plan 3F : Floor Plan (2) & Elevations





Application Number: 18/00176/REM

Plan 3G : Cross Section Plan






Application Number: 18/00176/REM

Plan 3H: Landscape Strategy Plan





Application Number: 18/00176/REM

Plan 3I : Aerial Photograph