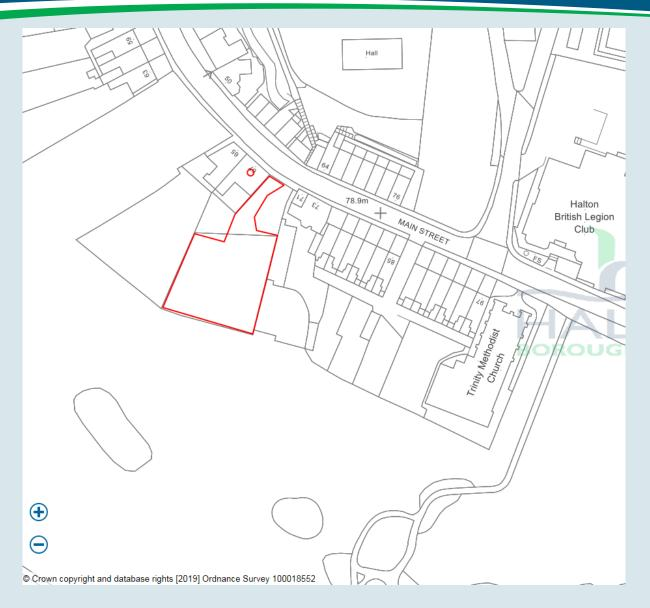


Development Control Committee 8th April 2019





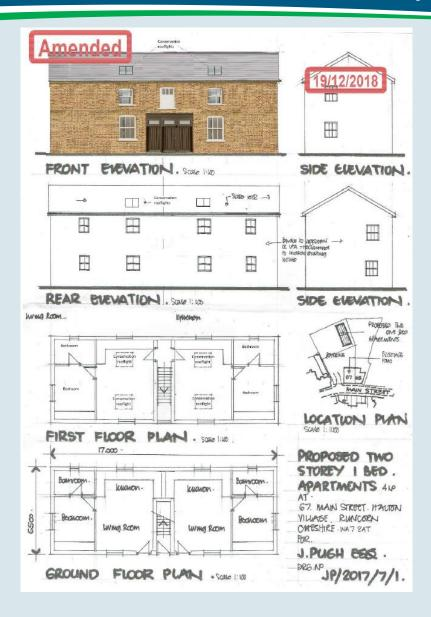




Plan IA: Location Plan



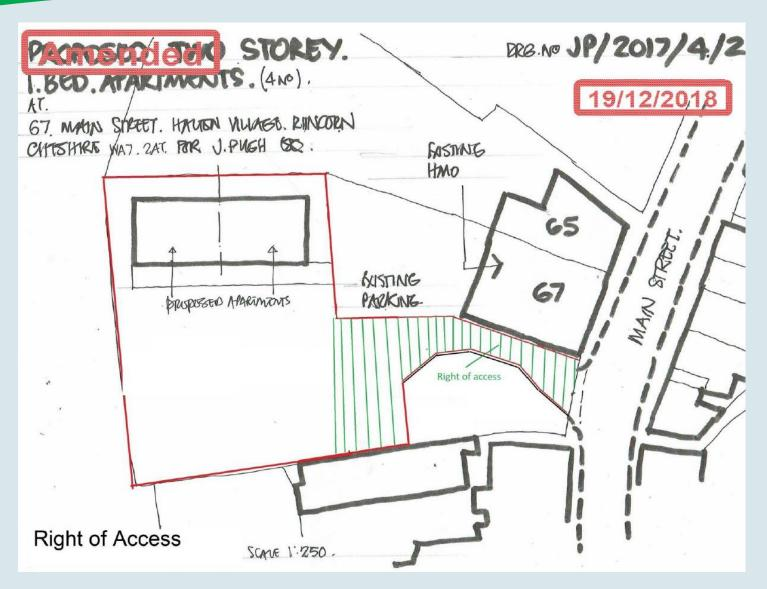




Application Number: 17/00497/FUL

Plan IB: Proposed Elevations





Application Number: 17/00497/FUL

Plan IC: Right of Access Plan






Application Number: 17/00497/FUL

Plan ID: Proposed Landscaping Plan



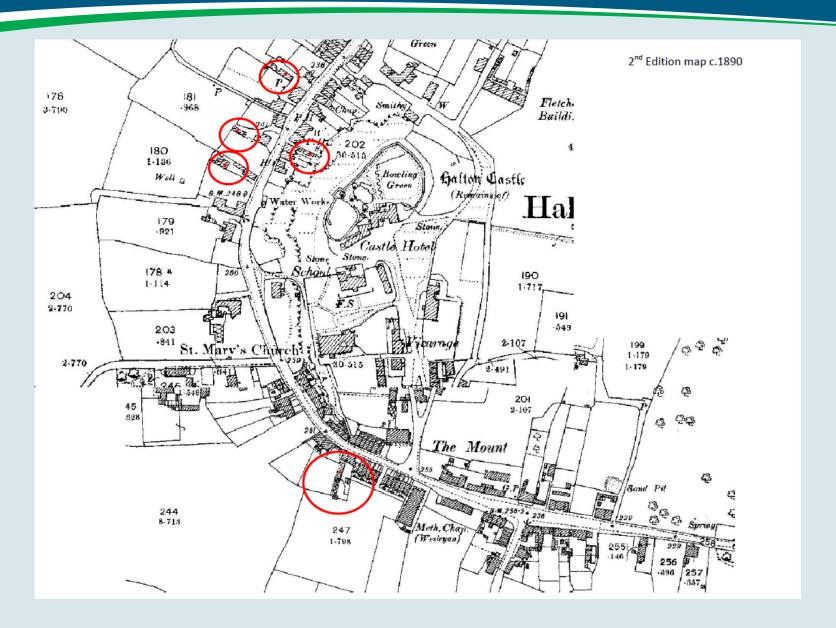




Application Number: 17/00497/FUL

Plan IE: Aerial Photograph





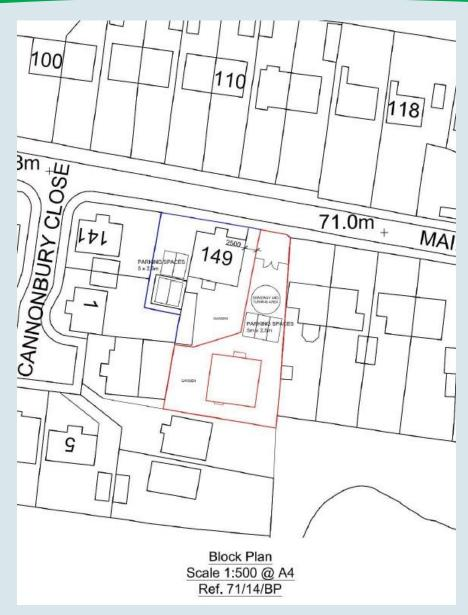
Plan IF: Additional Information





Plan IG: Additional Information





Plan IH: Additional Information