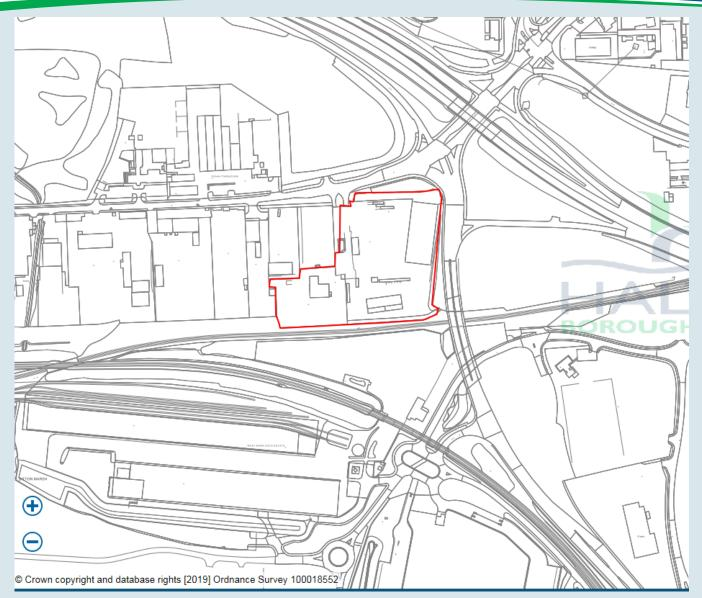


Development Control Committee 13th May 2019










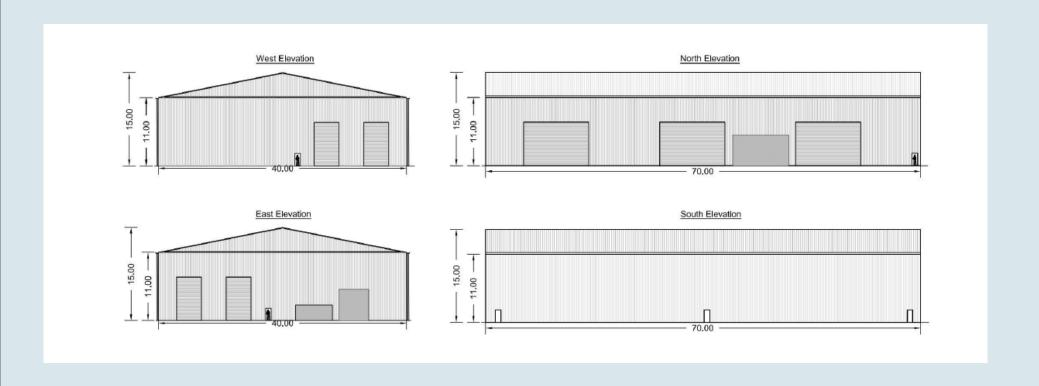
Development Control Committee



Application Number: 18/00567/FULEIA

Plan IB: Existing Site Elevations Plan

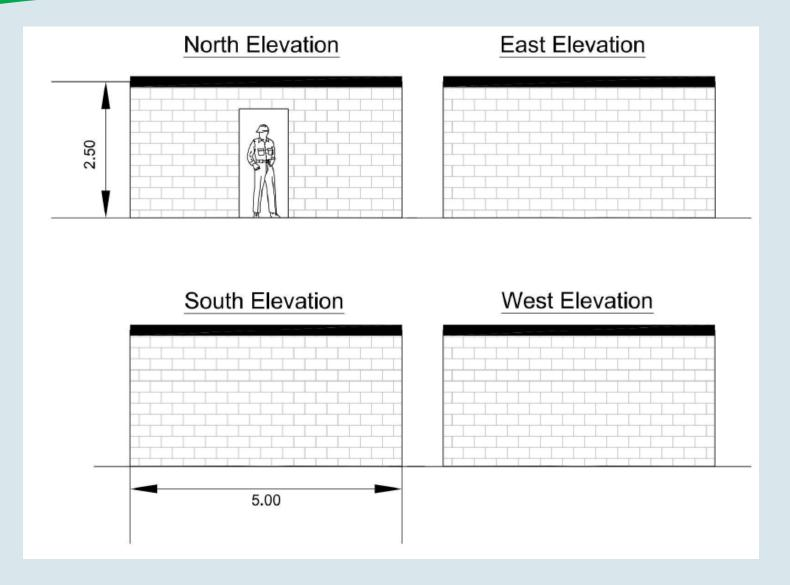










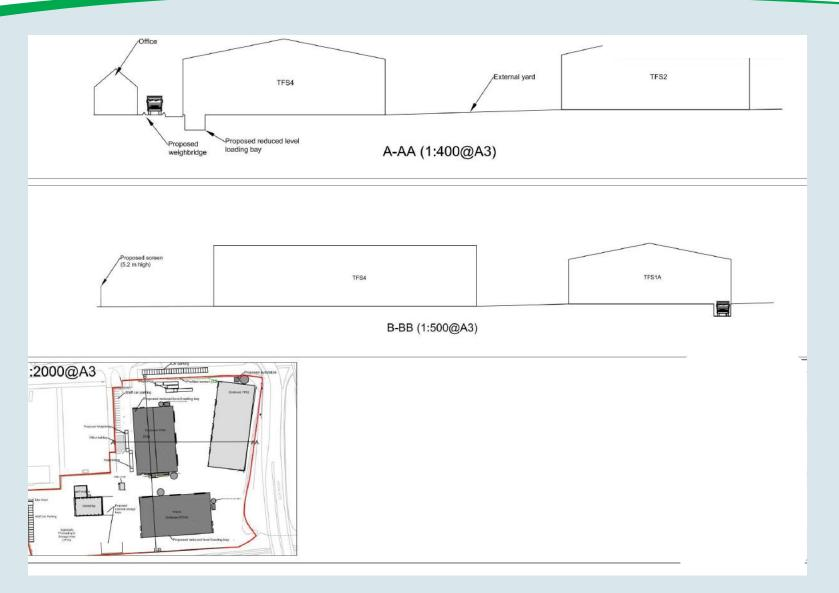


Application Number: 18/00567/FULEIA

Plan IE: Proposed Sub Station Elevations







Application Number: 18/00567/FULEIA

Plan IF: Proposed Cross Section Plan



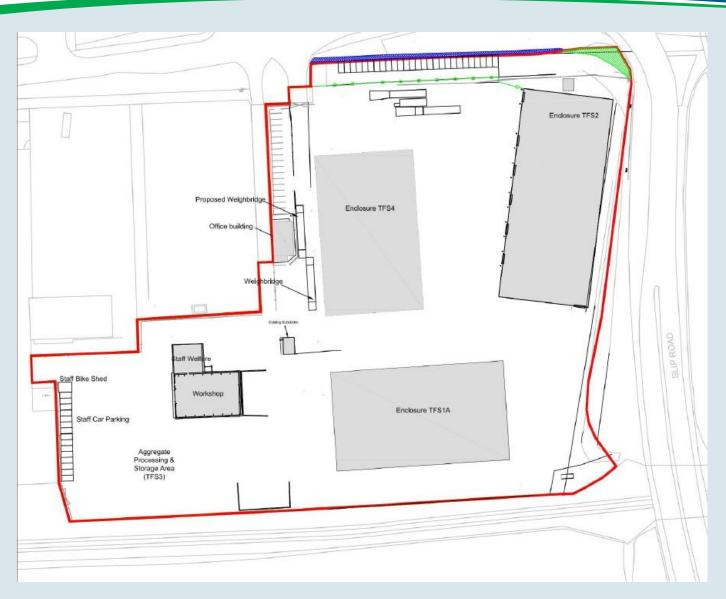




Application Number: 18/00567/FULEIA

Plan IG: Proposed Site Drainage Plan



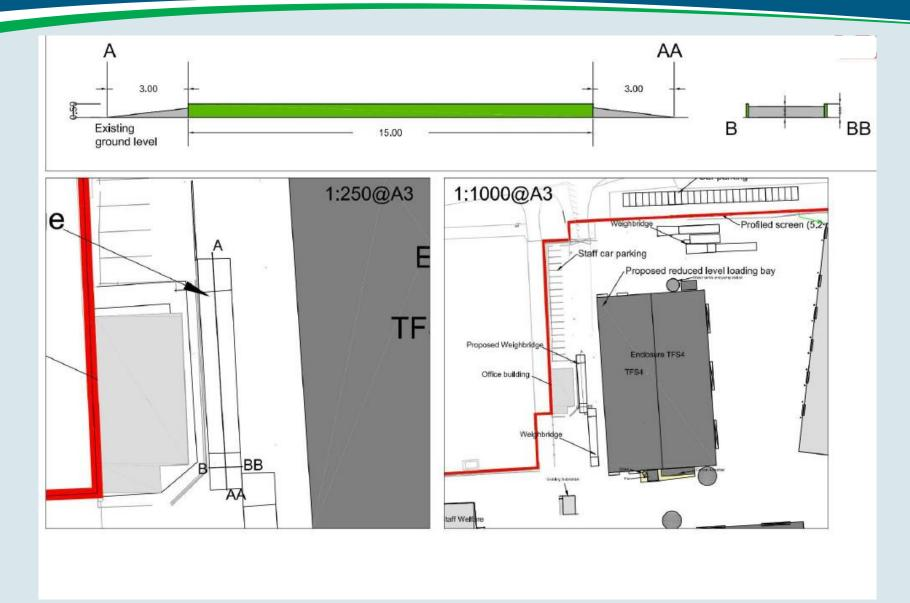


Application Number: 18/00567/FULEIA

Plan 1H: Landscape Plan







Application Number: 18/00567/FULEIA

Plan II: Weighbridge Plan



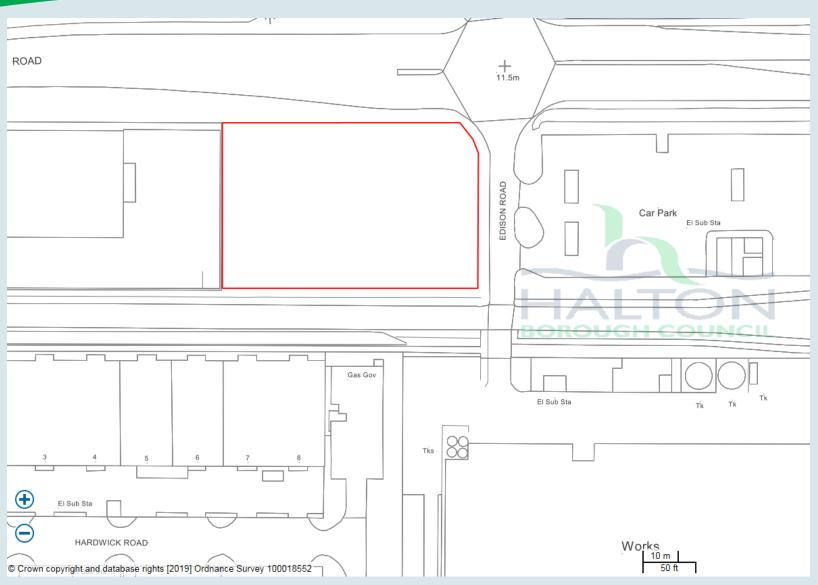




Application Number: 18/00567/FULEIA

Plan IJ: Aerial Photograph

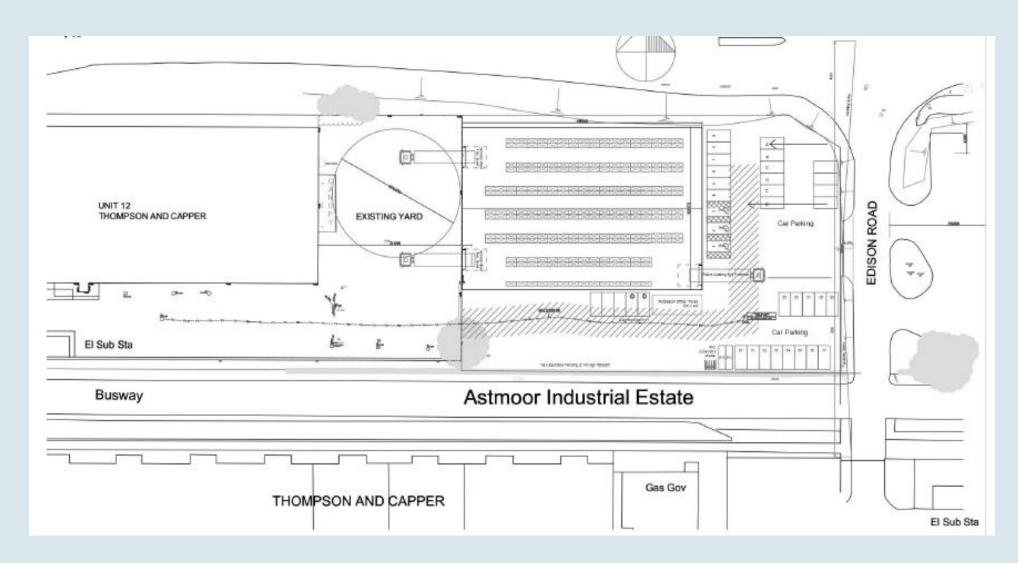




Application Number: 19/00080/FUL

Plan 2A: Location Plan



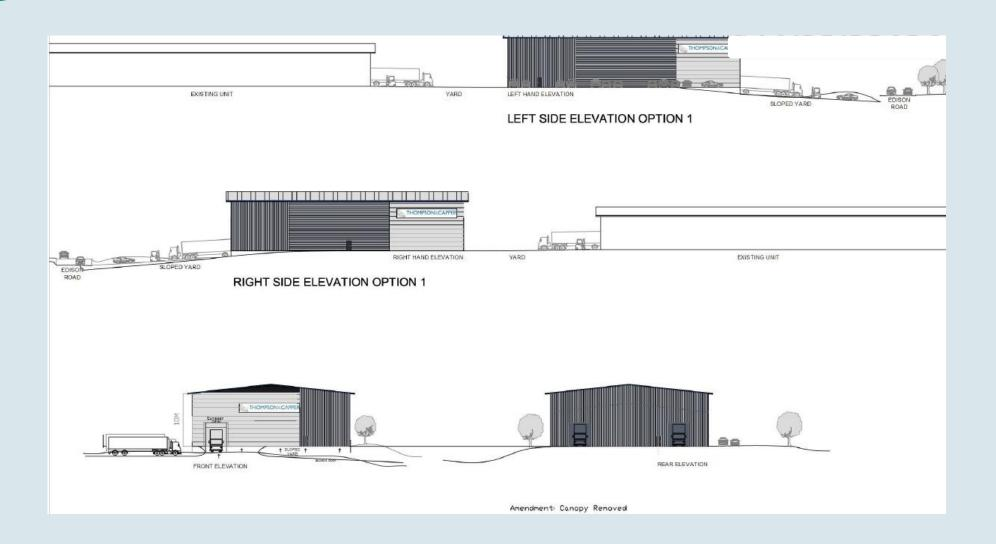


Application Number: 19/00080/FUL

Plan 2B: Block Plan








Application Number: 19/00080/FUL

Plan 2C: Elevations Plan







Application Number: 19/00080/FUL

Plan 2D : Aerial Photograph





Application Number: 19/00190/P3JPA

Plan 3A: Location Plan

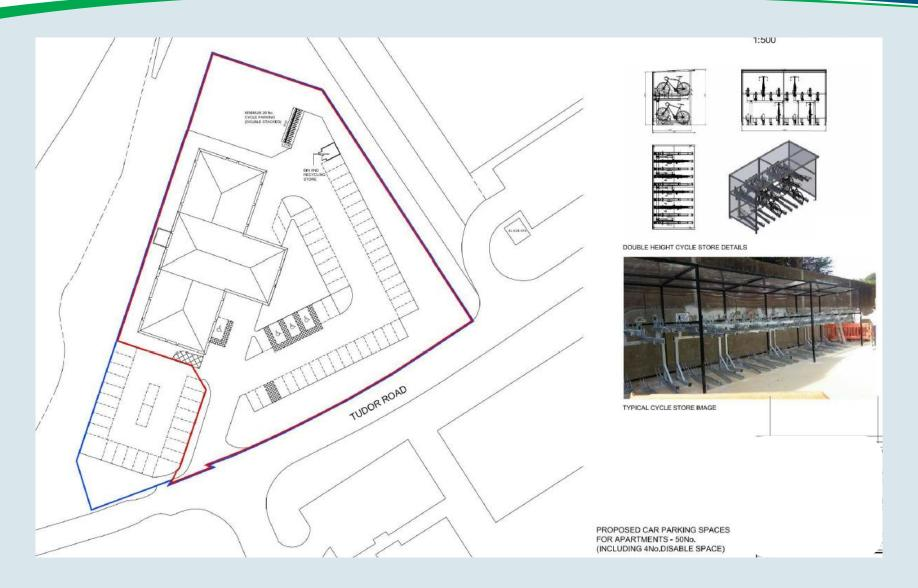




Plan 3B : Proposed Ground, I $^{\mbox{\scriptsize st}}$ & $2^{\mbox{\scriptsize nd}}$ Floor Plan








Application Number: 19/00190/P3JPA

Plan 3C: Proposed Site Plan

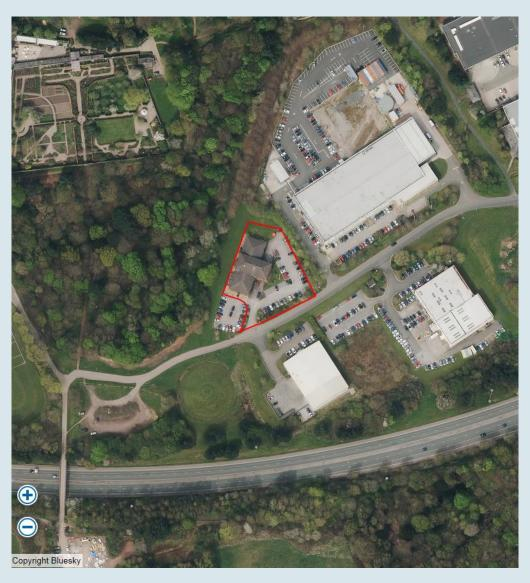
Development Control Committee



Application Number: 19/00190/P3JPA

Plan 3D: Proposed Footpath Improvements





Application Number: 19/00190/P3JPA

Plan 3E: Aerial Photograph