


# Development Control Committee 2<sup>nd</sup> August 2021









Application Number: 20/00479/FUL

Plan IA: Location Plan





Application Number: 20/00479/FUL

Plan I B: Site Plan





Application Number: 20/00479/FUL

Plan IC: Proposed Elevations



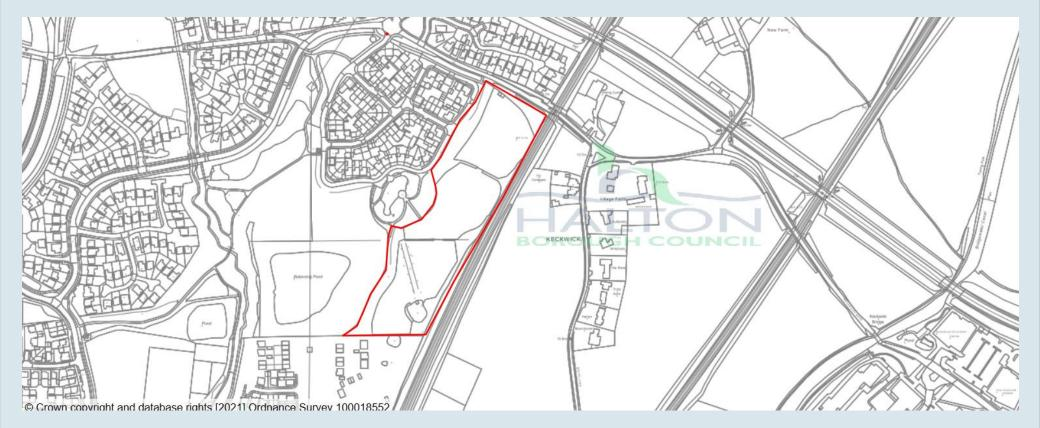


CODVIIONE BIUESKV I

Application Number: 20/00479/FUL

Plan ID: Aerial Photograph

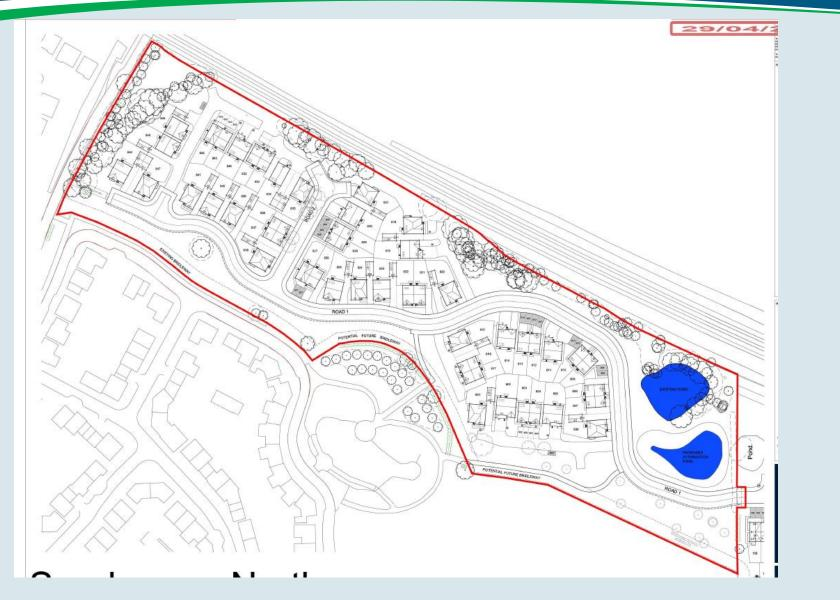




### Application Number: 20/00573/FUL

Plan 2A: Location Plan





Application Number: 20/00573/FUL

Plan 2B: Site Layout (1)





Application Number: 20/00573/FUL

Plan 2C: Site Layout (2)





Application Number: 20/00573/FUL

Plan 2D: Proposed Elevations (1)





Application Number: 20/00573/FUL

Plan 2E: Proposed Elevations (2)





Application Number: 20/00573/FUL

Plan 2F: Proposed Elevations (3)

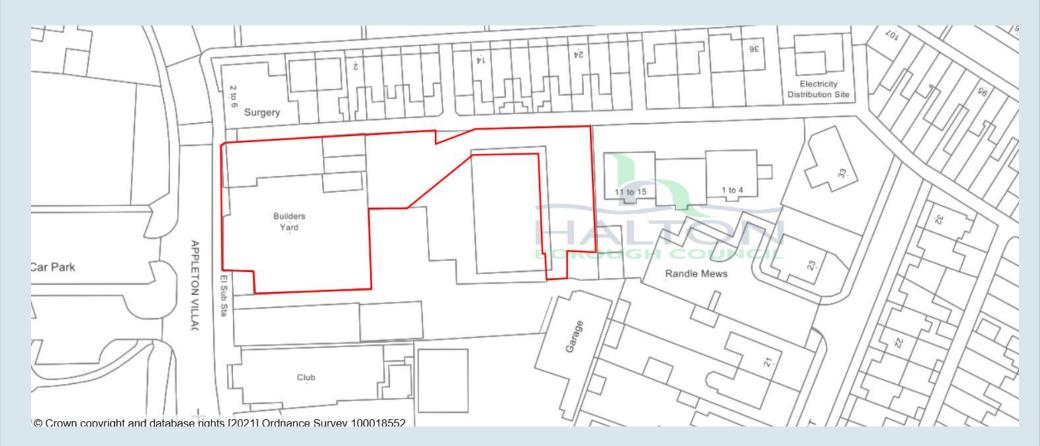




Application Number: 20/00573/FUL

Plan 2G: Aerial Photograph





Application Number: 20/00594/FUL

Plan 3A: Location Plan (1)

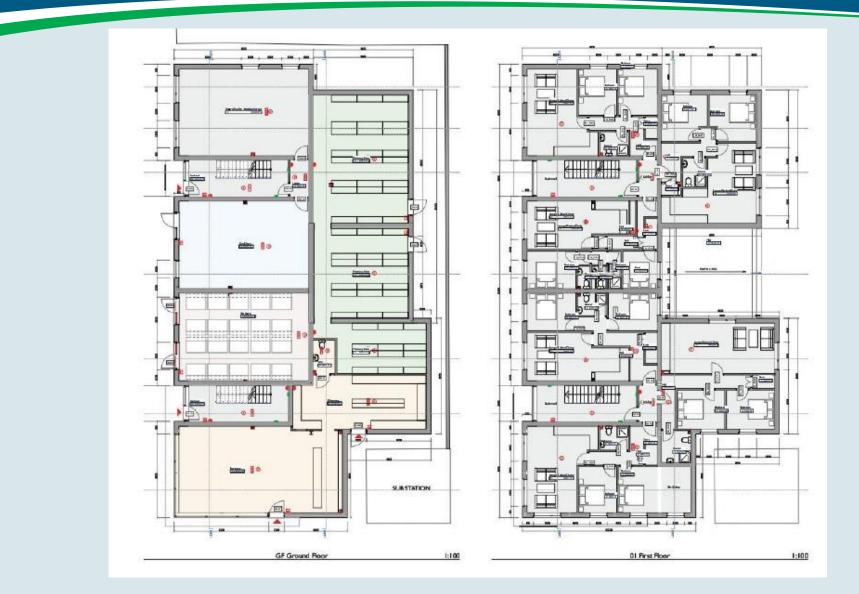




Application Number: 20/00594/FUL

Plan 3B: Site Layout Plan

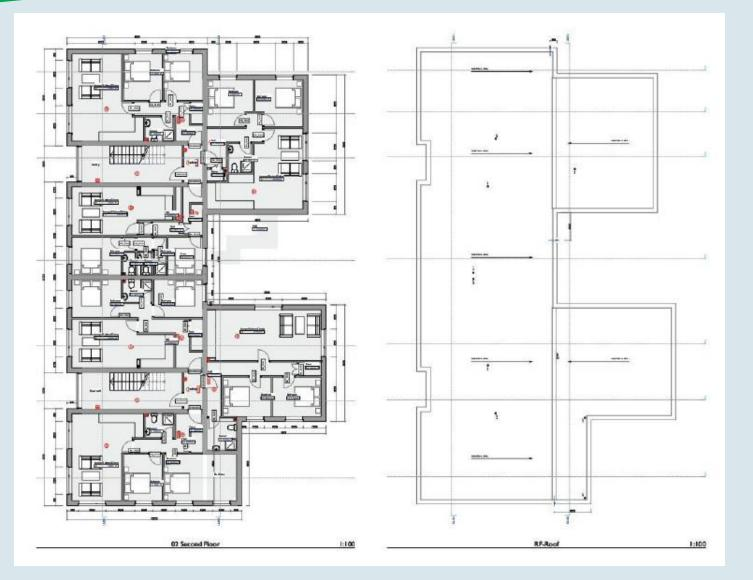




Application Number: 20/00594/FUL

Plan 3C: Floor Plans (1)

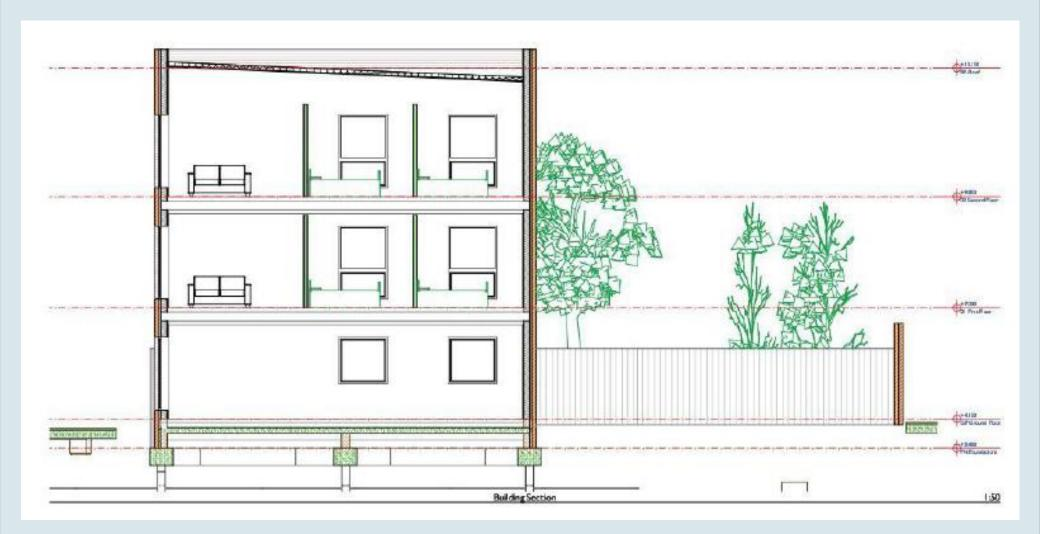




Application Number: 20/00594/FUL

Plan 3D: Floor Plans (2)





Application Number: 20/00594/FUL

Plan 3E: Sections





Application Number: 20/00594/FUL

Plan 3F: Proposed Elevations

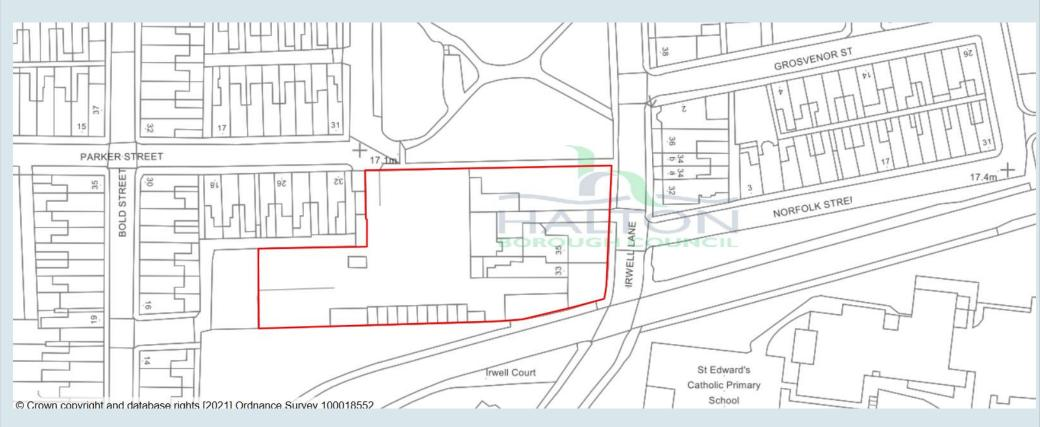




Application Number: 20/00594/FUL

Plan 3G: Aerial Photograph

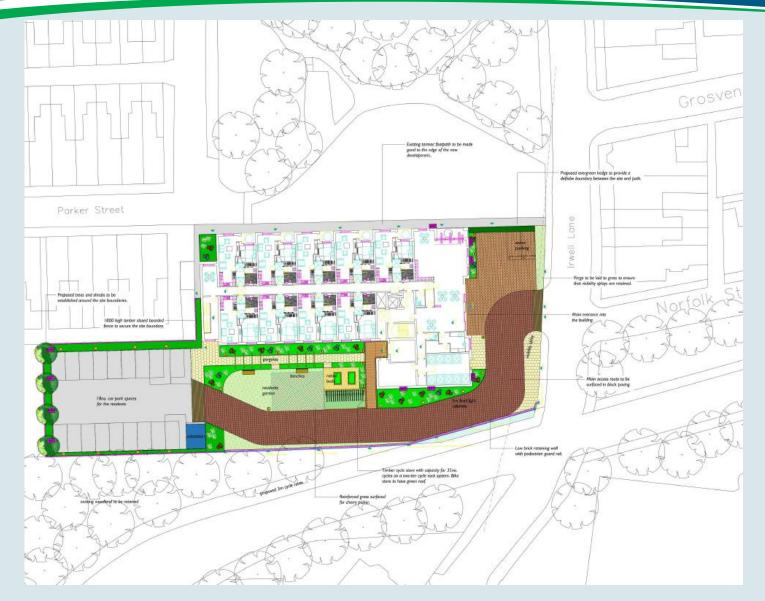




Application Number: 21/00235/FUL

Plan 4A: Location Plan

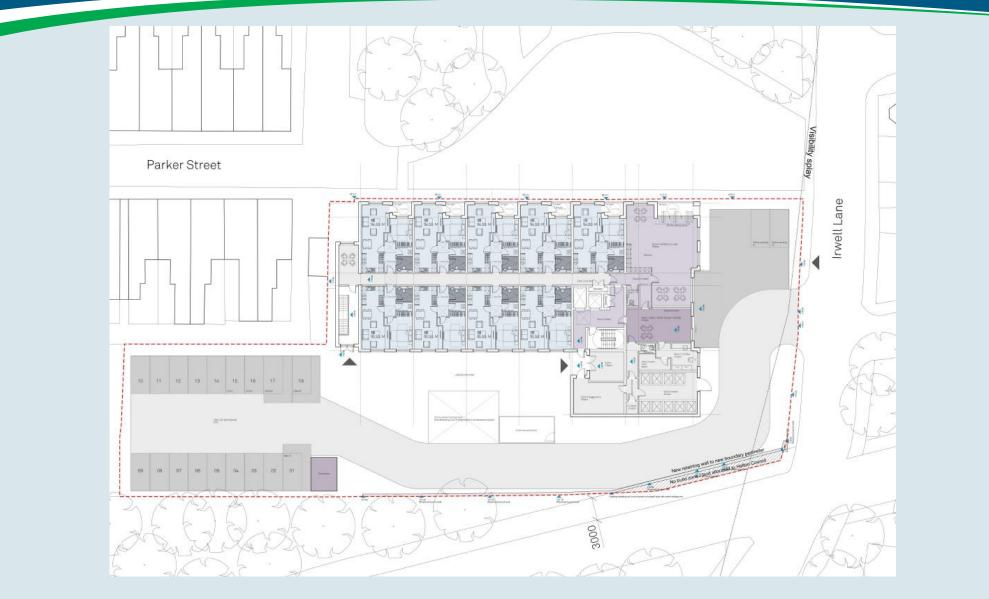




Application Number: 21/00235/FUL

Plan 4B: Landscape Masterplan





Application Number: 21/00235/FUL

Plan 4C: Proposed Floor Plan (1)





Application Number: 21/00235/FUL

Plan 4D: Proposed Floor Plan (2)





Application Number: 21/00235/FUL

Plan 4E: Proposed Floor Plan (3)





Application Number: 21/00235/FUL

Plan 4F: Proposed Elevations (1)





Application Number: 21/00235/FUL

Plan 4G: Proposed Elevations (2)





Application Number: 21/00235/FUL

Plan 4H: Proposed Elevations (3)





Application Number: 21/00235/FUL

Plan 4I: Proposed Elevations (4)

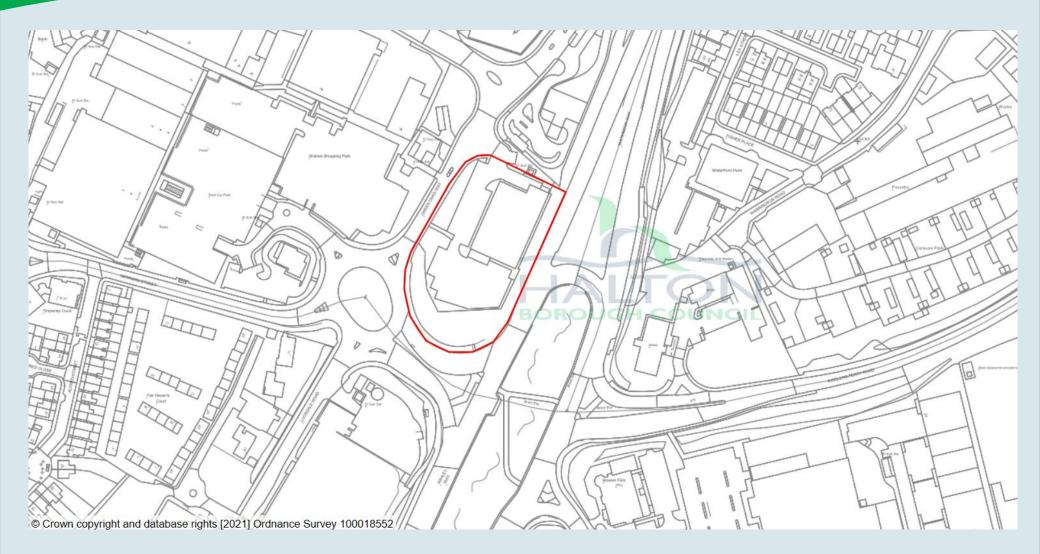




### Application Number: 21/00235/FUL

Plan 4J: Aerial Photograph





# Application Number: 21/00278/FUL

Plan 5A: Location Plan





Application Number: 21/00278/FUL

Plan 5B: Site Plan





Application Number: 21/00278/FUL

Plan 5C: Proposed Elevations (1)





Application Number: 21/00278/FUL

Plan 5D: Proposed Elevations (2)





# Application Number: 21/00278/FUL

Plan 5E: Aerial Photograph





### Application Number: TPO 126

Plan 6A: Location Plan





### Application Number: TPO 126

#### Plan 6B: Aerial Photograph